

E St

1





Digital Social Teacher



www.digitalsocialteacher.in*



- The large landings is alled ocean.
 The large water body is called ocean.
- The large landmass is called continent.

Africa North America 2. South America 3. Antarctica 5. Europe Australia (smallest continent) 6. 1.

A TO SHE ALL AND

iter :

Prove Black

A. C.



1. Pacific Ocean (Largest) 2. Atlantic Ocean 3. Indian Ocean 4. Antarctica Ocean 5. Arctic Ocean (Smallest)

1. C.

2.01

ARCTIC OCEAN

PACIFIC OCEAN

INDIAN OCEAN PACIFIC

OCEAN

ANTARCTIC OCEAN

O C T T T T

PACIFIC OCEAN

ANNER IN

AFRICA INDIAN OCEAN

EUROPE

ARCTIC OCEAN

ASIA

AUSTRALIA

PACIFIC OCEAN

ANTARCTIC OCEAN

ANTARCTICA

1. Which is the largest continent in the world?

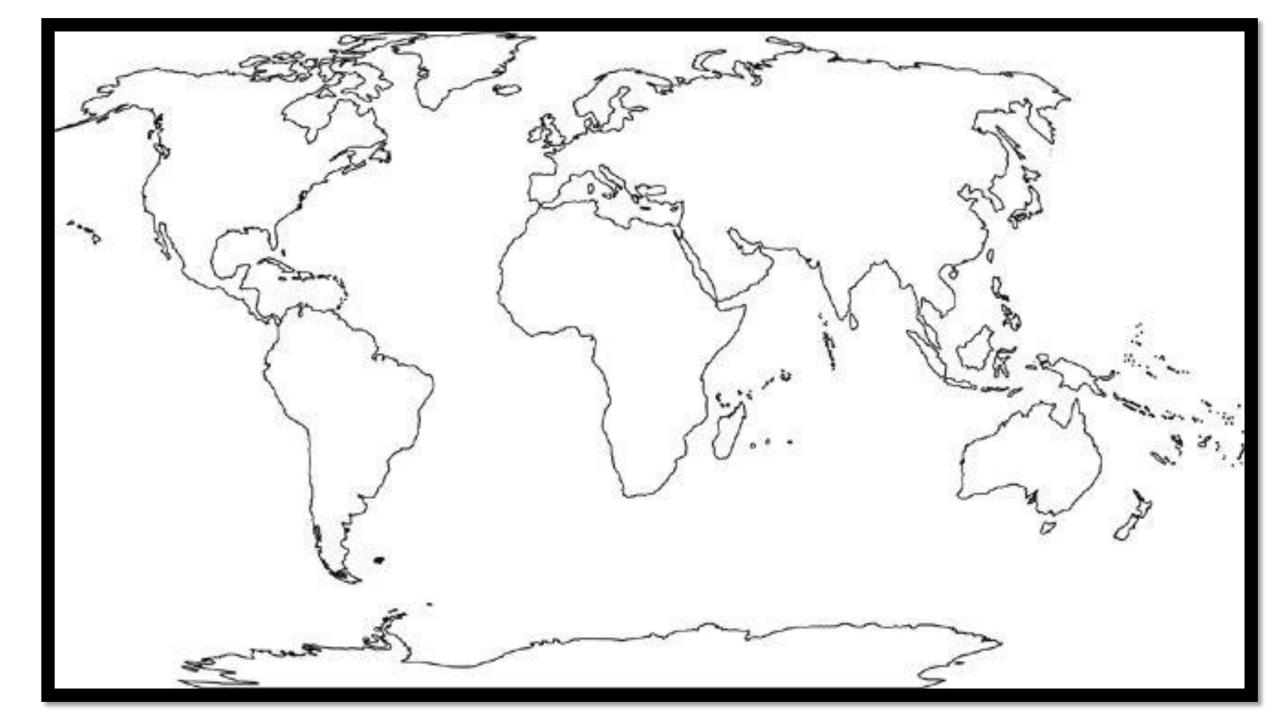
2. Which is the largest ocean in the world? **Pacific Ocean**

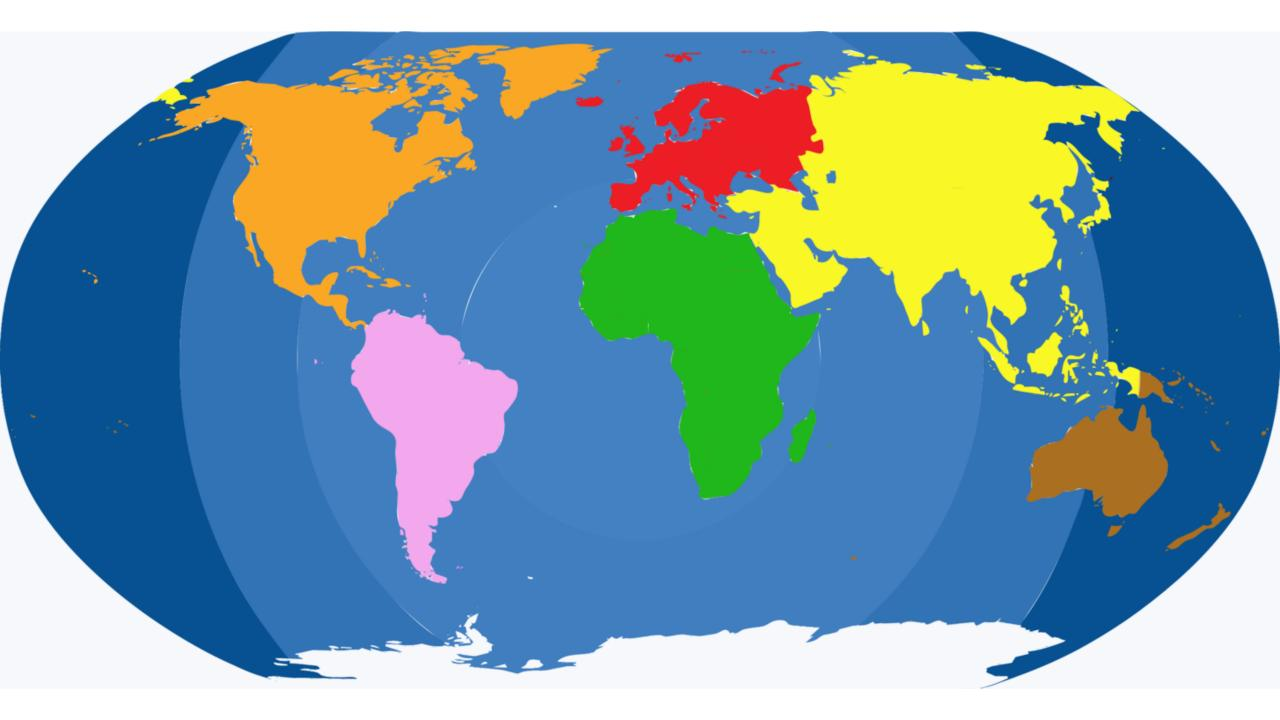
3. Which is the smallest ocean in the world? **Arctic Ocean**

4. Which is the smallest continent in the world? Australia

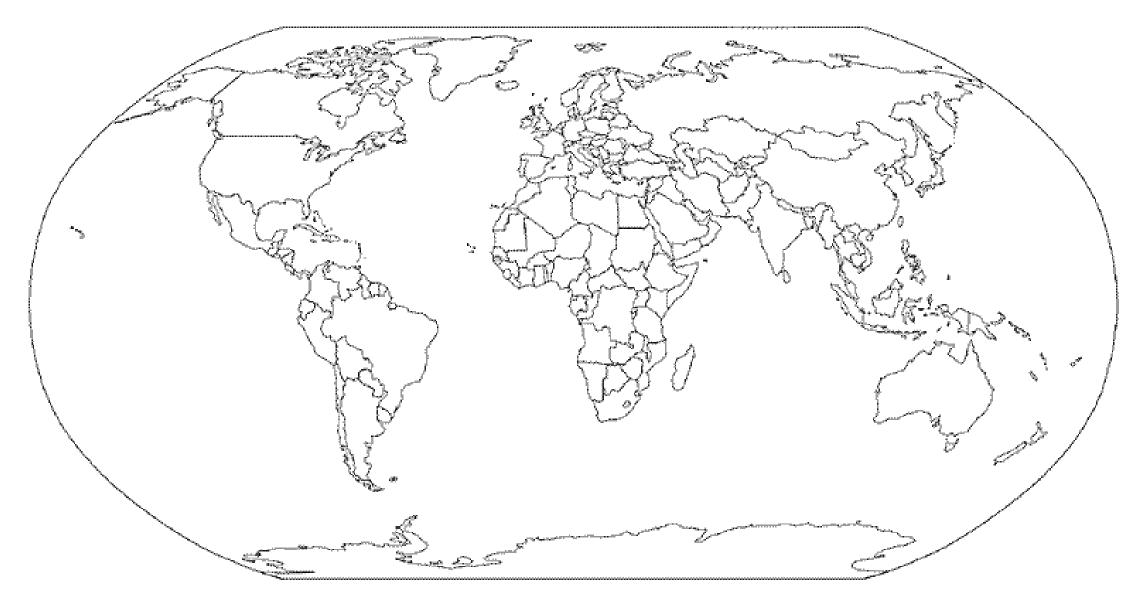
5. India is located in which continent?

6. Which ocean separates Europe and North America? Atlantic Ocean





Map of the World Showing Major Countries





- There are seven continents in the world. They are: Asia, Africa,
 North America, South America, Antarctica, Europe and Australia.
- Among seven continents Asia is the largest continent and Australia is the smallest continent.
- There are five oceans in the world. They are: Pacific, Atlantic, Indian, Antarctic and Arctic ocean.
- Among five oceans Pacific ocean is the largest ocean and arctic ocean is the smallest ocean.

Special Thanks to AP-SCERT

1

Created by:

Rambabu Sunkari sa(ss),

ZPHS, GARUDABILLI

Vizianagaram Dt

www digitalsocialteacher.in